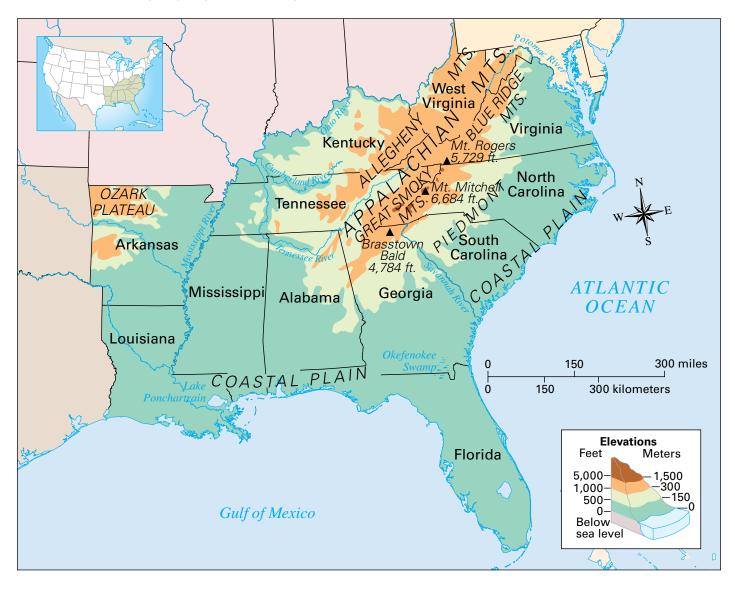
Geography Investigation: Elevation in the Southeast



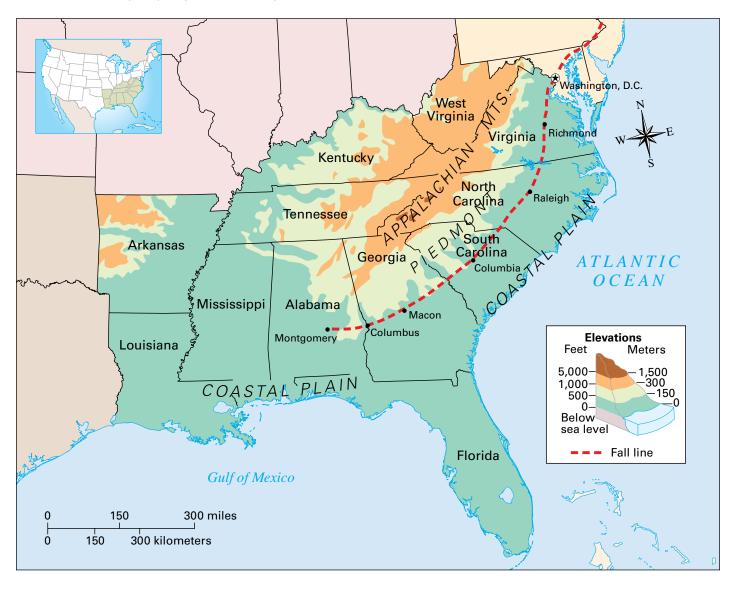
- What elevation is shown in dark green? In light green? In orange?
- What mountain ranges are shown on the map?
- In which colored area would you most want to live? Why?
- 4. Describe one way in which you think elevation affects life in the Southeast.

Geography Investigation: Rivers and Ocean of the Southeast



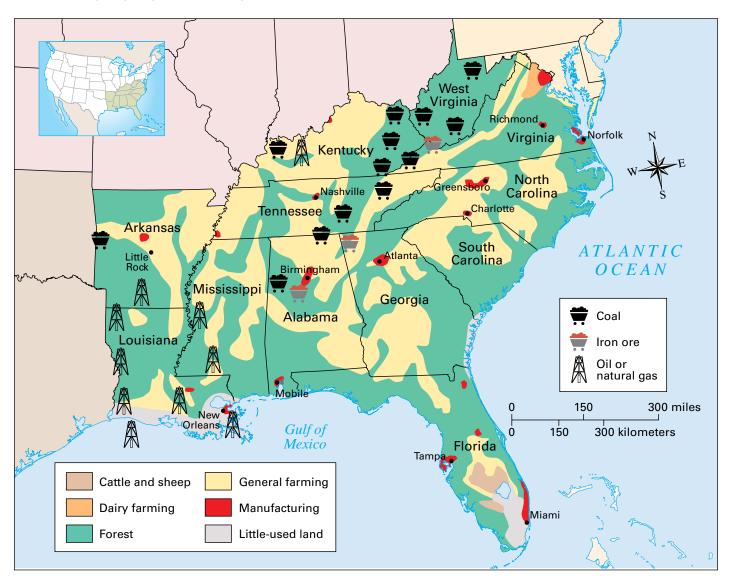
- 1. How many states in the Southeast have borders that are rivers?
- 2. What large bodies of water are to the south and east of the Southeast region?
- On the placard, trace a water route with your finger that would allow you to visit every state in the Southeast region.
- 4. Describe one way in which you think the rivers and the ocean affect life in the Southeast.

Geography Investigation: The Fall Line in the Southeast



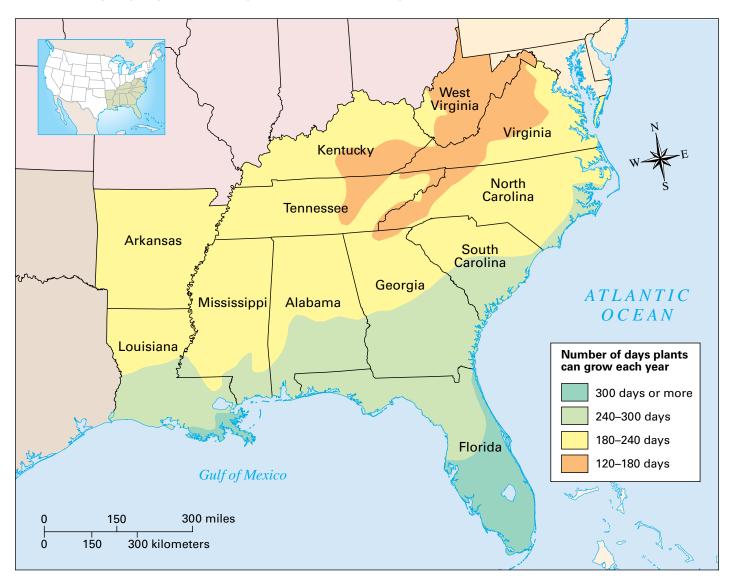
- Where are the mountains and the plains located on this map?
- 2. At the fall line, waterfalls are formed where there is a quick drop in elevation. How many cities are on or near the fall line on this map?
- Why do you think so many cities were built near waterfalls on the fall line?
- Describe one way in which you think the fall line affects life in the Southeast.

Geography Investigation: Natural Resources of the Southeast



- In which state in the Southeast might you find the most coal? Iron? Oil?
- Where do you find the most manufacturing in the Southeast—near cities or farms?
- What sorts of jobs would you expect to find in the Southeast?
- 4. Describe one way in which you think natural resources affect life in the Southeast.

Geography Investigation: Growing Seasons in the Southeast



- What does dark green on the map represent? Light green? Yellow? Orange?
- 2. Cotton plants need a six-month growing season. Where in the Southeast might cotton not grow well?
- Why do you think so many oranges are grown in Florida?
- 4. Describe one way in which you think the lengthy growing season affects life in the Southeast.

Geography Investigation: Dangerous Weather in the Southeast



- What weather event do you see in this picture?
- 2. What is the dark, vertical object in the center of the photograph?
- 3. What do you think people in this location might have experienced at the time this photograph was taken?
- 4. Describe one way in which you think the type of weather event shown in this picture affects life in the Southeast.